Marine Parks Guide

Marine Parks

Guide 2 0 2 4



TOKYO

METROPOLITAN
GOVERNMENT



# Marine Parks Chart

Page	Park	Facilities guide	Welfare facilities	Features
3	Odaiba Marine Park	#P * ! > * * 3 = ?	& <b>** &amp; % </b>	Enjoy a variety of activities including the beach and running
4	Symbol Prome- nade Park	HP to see		A park that links the attractions of Tokyo Waterfront City
7	Harumi Port Park	<b>₩P</b> ≉		Has a café with a view of the central Tokyo/water- front area
8	Tatsumi Seaside Park	PS		Various new sports can be enjoyed here
9	Kasai Marine Park	Reservation (required/Paid)	& <u>L</u>	Enjoy observing nature, fishing, barbecuing, and more
10	Wakasu Seaside Park	P6S 3	& <b>!</b>	Enjoy golf, ocean fishing, and yachting
11-12	Tokyo Port Wild Bird Park	<b>₩</b> P <b>&gt; * *</b>	6 6 6 6	Events are held here by birdwatching societies and other groups
13-14	Oi Central Seaside Park  Sports Forest  Nagisa Forest	PSYS Recentling required (Paid)	& <b>.</b>	Sports Forest contains a dog run. Nagisa Forest is a famous place for nature observation
15	Jonanjima Seaside Park	Figure 1 Separation required/Paid)	& P & C	A famous spot for watching aircraft where you can enjoy skateboarding, camping, the beach, and more
	Aomi Kita Port Park		E	See Japan's first Antarctic exploration ship, SOYA
	Aomi Minami Port Park	**	8	See giant container ships and cranes up close
16	Mizu-no-hiroba Park		& <u>14</u>	Watch the water buses while enjoying the sea breeze
	Tatsumi Greenway	<b>*** ***</b>	E C	A famous spot for viewing the cherry blossoms in the spring
	Keihinjima Tsubasa Park	<b>HP=3 6</b>	& <b>i</b>	A park on the shore opposite Haneda Airport
17-18	Umi-no-Mori Park	$\triangle$		Under Construction
	Akatsuki Port Park	#P=36		Enjoy fishing while looking out over the sea
	Aomi Greenway			A place where people working nearby can relax
	Aomi Central Port Park	<b>41 \$</b>		Offers a baseball field surrounded by greenery
	Ariake Nishi Port Park		b	Adjacent to the water bus terminal
	Ariake Kita Greenway	Please check the map on P.6 park's entrance/exit.	6 for the location of the	Enjoy fishing and the canal view
	Ariake Tennis Park	<b>₩P%</b> 膏		A major tennis facility equipped with different types of courts
	Higashi Yashio Greenway	<b>6</b>		Adjacent to the Tokyo International Cruise Terminal
	Ariake Seaside Park	<u> </u>		Adjacent to Ariake Arena

Page	Park	Facilities guide	Welfare facilities	Features
	Shin-kiba Park	Reservation	& <b>i</b> i	Have a picnic while gazing out over the sea
	Yumenoshima Greenway	required (free)		A seaside promenade and a promenade surrounded by verdant greenery
	Shin-kiba Greenway	<b>* * * *</b>	& Ca	Possible to jog here from Tatsumi
	Harumibashi Park	3 🗃		A seaside promenade developed for the new community
	Harumi Greenway	<b>1</b>		Enjoy fishing and the sea breeze
	Keihin Canalside Greenway	<b>● *</b> * * * * * * * * * * * * * * * * * *	6.46	Perfect for jogging
	Oi Greenway	<b>H</b>	&	Enjoy obeserving nature while strolling through the park
	Tokai Greenway	3		Connects Minato-ga-oka Port Park, Tokyo Port Wild Bird Park, and Oi Central Seaside Park
	Jonanjima Greenway			A greenway connected to Jonanjima Seaside Park
	Keihinjima Greenway	<b>11</b> 3 <b>6</b> 6	& <b>i</b>	Connects to Keihinjima Tsubasa Park
	Shinagawa Kita Port Park	<b>**</b> **	& i iii ii	Offers a baseball field
	Container Terminal Park	Access by public transportation is limit	ited. Please be careful.	
	Jonanjima Port Park			Open field for leisure and sports
	Keihinjima Port Park			A park with a wide open lawn
	Minato-ga-oka Port Park	HP=>=	& <u>L</u>	Enjoy strolling in highly diverse scenery
	Tokai Port Park	<b>₩₽</b> ₩3	长气	Get close to the water on the revetment facing the sea
	Shibaura Minami Port Park		&	Look out over the Port of Tokyo from beneath the Rainbow Bridge
<i>l</i> larir	ne park types	Seaside Park Port Park Greenwa		es parks in which visitors may use e grills, etc. (use of open fires is

Parking area

Baseball ground

Other sports facilities

Bird/nature watching

Large scale construction work planned

Ostomate Toilet

## 

Sandy beach (shellfish gathering)

Beautiful scenery/ nightscape

Barrier-free restroom (with audio guide)

Toilet

Cycling

Barbecue

ණ

Sailing







Tennis court

Campground

Rocky shore/revetment

Barrier-free restroom

Change Diaper



portable barbecue grills, etc. (use of open fires is prohibited). However, this is limited to daytime hours and there are restrictions on the areas where barbecuing may be conducted. Please bring your own food and water and take all garbage home with you.Reserving spots in the park by leaving items on the ground is not permitted.(Some parks require reservations.)



Tools other than rakes may not be used for Tools other than rakes may not be used for shellfish gathering. The shellfish gathering limit is 2 kilograms per person.



Parks where fishing is permitted. Area restrictions on fishing and other rules apply. Please observe fishing etiquette.



Park where large scale construction work is



scheduled in FY2024 (information as of March 2024).

For information regarding temporary closures, please check the park's website. (There may also be construction at other parks. Please check directly with each park.)

For more details, such as accessibility information, please check with park offices.

Activities that may cause disruption, such as use of drones, or letting dogs off leads, are not permitted. For information on regulations, please check with park offices.

Thank you for preventing secondhand smoke exposure.

• 

Wi-Fi

Baby Chair

Nursing Room / Important

Fishing

Handicapped-accessible drinking fountain

Sog run

## **About Marine Parks**

In the past, the sea around Tokyo was home to a wide variety of fish and shellfish, and offered a place to relax and enjoy activities such as swimming and fishing. The sea and areas along the sea were strongly connected to the daily lives of the people.

However, as Japan entered the period of rapid economic growth of the 1950's, large-scale land reclamation projects advanced, factories located to the area, and expansion of the port continued. As a result, the sea around Tokyo was forgotten as a part of daily life, and residents lost an area where they could easily come and experience the sea.

In response, Tokyo reviewed the role that the sea once played in lives of residents, and set out to develop parks on reclaimed land where residents can experience the sea and nature, and enjoy sports and recreation. These parks are called Marine Parks.

Marine Parks can be divided into the following three categories.

## **Seaside Parks**

Parks established for the purpose of preserving and restoring the natural aquatic environment and providing a space for residents to enjoy water.



## **Port Parks**

Parks established for the purpose of maintaining the port environment and providing a space for residents to enjoy the scenery.



## Greenways

Parks established for the purpose of restoring the natural coastal environment in the Rinkai district, and providing a space for residents to enjoy greenery, while also providing a seamless connection between parks.



## Wildlife in Marine Parks



#### Fish/Shellfish

Fish such as gobies and Japanese sea bass are caught in some parks, including Wakasu Seaside Park, Jonanjima Seaside Park, and parks along canals. In recent years, young ayu fish have been observed in Odaiba Marine Park and Kasai Marine clams can be found in Odaiba Marine ma Seaside Park, these parks draw a lot of people during shellfish gathering

#### Crabs

Mudflats in Tokyo Port Wild Bird Park and Nagisa Forest of Oi Central Seaside Park are home to crabs such as Japanese shore crabs, Hemigrapsus penicillatus, subtropical pebble crabs, Mediterranean green crabs, and chigogani. On the basement floor of the Nature Observation Center in Tokyo Port Wild Bird Park, chigogani crabs welcome visitors, waving their claws in unison.

#### Birds

Birds that are often sighted along canals and at sea include great cormorants, grey ducks, pintails (winter), greater scaups (winter), black-headed gulls (winter), black-tailed gulls (summer), little grebes, and little terns (summer). Also, common kingfishers are found in Oi Central Seaside Park and Tokyo Port Wild Bird Park. More than 120 species of birds can be seen in Tokyo Port Wild Bird Park during the year. such as goshawks, shorebirds, ducks, and common moorhens.



Visitors will be introduced to the past, present, and future of the Port of Tokyo and Tokyo Waterfront City, which surround the

Touch screens show the 400-year history of land reclamation. Experience "Creation of Port: Virtual Explorer" through augmented reality and enjoy views from 100 meters above ground.

- Opening Hours: Tue to Thu and Sun 10:00~18:00
  - Fri, Sat and the day before a national holidays 10:00~21:00
- \*Last admission is 30 minutes before the closing time
- Closed day : Monday, New Year holiday from Dec 28 to Jan 4
- Location : 20F Aomi Frontier Building 2-4-24 Aomi, Koto-ku, Tokyo 135-0064
- : Tel:03-5500-2587 Fax:03-5500-2589 Contact
- Access : Yurikamome

Get off at Telecom Center Station/1 min.walk

Rinkai Line

Get off at Tokyo Teleport Station/15 min.walk

Website:https://www.tokyo-minatorie.com

\*Admission is free



















https://www.tptc.co.jp/park/01\_02

Odaiba Marine Park is located adjacent to the No. 3 Battery and encircles a quiet cove. Enjoy activities such as windsurfing and playing on the park's sandy beach. The park also offers exceptional views of the ships traveling to and from the port, the city across the

Opened	December 1,1975
Area	510,809.79 m (including 435,395.00 m of water)

Rainbow Bridge, and beautiful sunsets.

#### **Facilities**

Marine House	Showers	¥200/5 min.	
	Lockers	¥300/use	
Board storage		(62 spaces) ¥6,900/mo./board	
Board wash		(8 locations) ¥100/5 min.	
Parking area Managed by Tokyo Teleport Center, Inc. \$\mathref{D}\$03-5500-5672		Central parking area in park - 101 spaces - ¥400 for the first 1 hrs. ¥200/30 mins. thereafter North entrance parking area - 244 spaces - ¥400 for the first 2 hrs. ¥200/30 mins thereafter ¥2,000/for up to 24 hrs.	







Daiba Park (Managed by the Bureau of Construction) ☎03-5500-0385 Historic site North entrance-parking area (244 space Recreational Water Board storage **Odaiba Beach** Statue of Liberty (Replica) Central parking area (101 spaces) Boardwalk Government vehicle ramp ship berths Shiokaze Park ☎03-5500-0385 (Managed by the Park Management Office (Shop)

Location: 1-4 Daiba, Minato -ku, Tokyo 135-0091

■Contact: Odaiba Marine Park Management Office Tel: 03-5531-0852 Fax: 03-3599-9052

■Filming and photography permits: Park Center Tel: 03-5500-2455(9:00a.m.-3:00p.m.)

Rainbow Bridge

Odaiba Marine Park

Yurikamome: Get off at Odaiba-kai-

hinkoen Station or Daiba Station/3 min.

Rinkai Line: Get off at Tokyo Teleport/10

Water bus: Get on at Hinode Pier (8

min. walk from JR Hamamatsu Station)

and get off at Odaiba Marine Park

Bus: Get on the Umi 01 bus at Toei Subway/Tokyo Metro Monzen-Nakacho Station and get off at Odaiba-kaihinkoen

Station or Daiba Station/4 min. walk

Tokyo International

Cruise Terminal

(approx. 20 min. ride)

min. walk

Ariake-Tennis-r

? : Bus stop

Access





## **SYMBOL PROMENADE PARK**

https://www.tptc.co.jp/park/01\_04



2 and 3 chome Ariake, Koto-ku, ■ Contact:Odaiba Marine Park Management Office Tel: 03-5531-0852 Fax: 03-3599-9052

> ■ Filming and photography permits Tel: 03-5500-2455(9:00a.m.-3:00p.m.)

1 and 2 chome Daiba. Minato-ku

1 and 2 chome Aomi. Koto-ku

Symbol Promenade Park connects the districts of Aomi, Ariake, and Daiba, as well as various facilities in the Waterfront Subcenter. In the evenings each area is illuminated with romantic lights.

#### **Center Promenade**

An east-west promenade connecting the Central Plaza and Stone and Light Square. Tokyo Teleport Station Plaza is registered as a venue for the Heaven Artist project.



Sunset in Tokyo Waterfront City seen from Yume-no-Ohashi Bridge.

Opened April 1,1996 264.446.73 m



Flowerbeds showcasing the colors of summer.

# Access Tokyo Internationa Cruise Terminal : Bus stop

Yurikamome: Get off at any station between Odaiba-kaihinkoen and Ariake Rinkai Line: Get off at Tokyo Teleport or Kokusai-Teniiio

Water bus: Get on at Hinode Pier (8 min. walk from JR Hamamatsu Station) and get off at Tokyo Big Sight

#### **East Promenade**

A north-south promenade connecting Tokyo Big Sight and Ariake Tennis Park. The Stone and Light Square at its center is also registered as a venue for the Heaven Artist project.



## The Tokyo 2020 Games Ariake

Stands in Symbol Promenade Park, next to the Stone and Light Square



## "TOKYO" Monument

A monument featuring the letters"TO-KYO" stands in front of Tokyo Teleport Station to commemorate the holding of the Tokyo 2020 Games in the waterfront



## **West Promenade**

A promenade from the Telecom Center Building which passes by the National Museum of Emerging Science and Innovation (Miraikan) and connects to the Daiba area. The Flame of Liberty can also be seen along the path. Central Plaza, renovated in April 2011, plays a central role in enlivening the area, with events of all types being held there.





This is a bronze replica of

the Statue of Liberty in Paris

which was brought to Odaiba

Marine Park for a period of

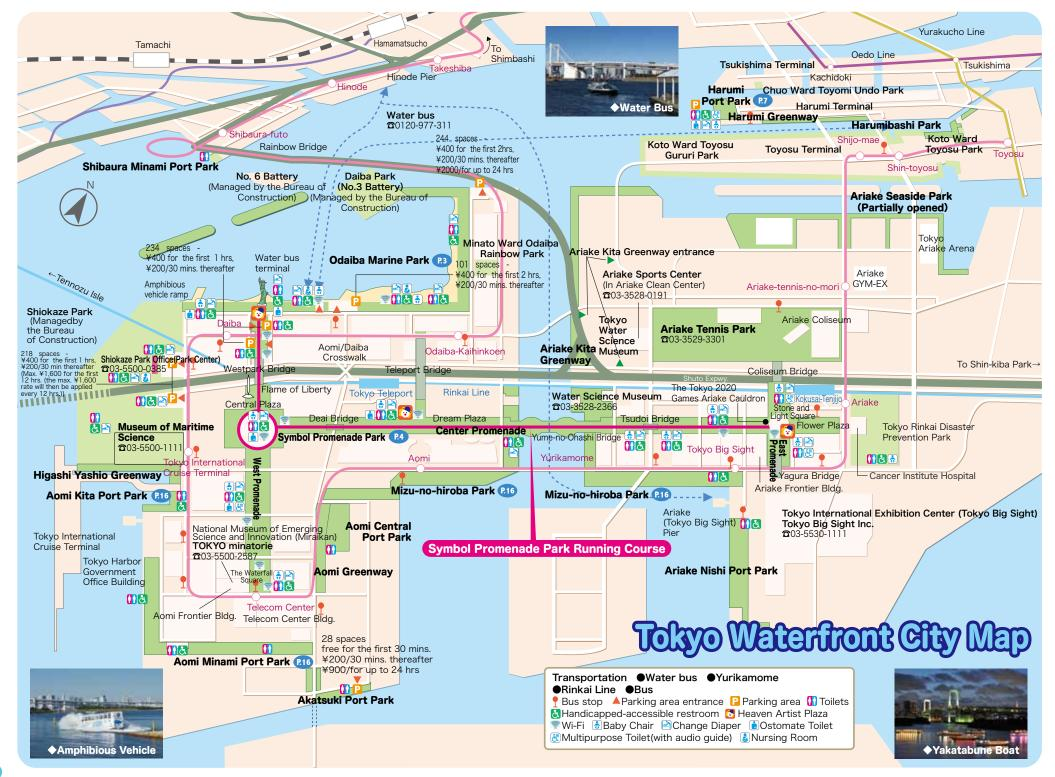
one year in April 1998 to mark

the Year of France in Japan.

The statue is about 11 meters

tall. The statue weighs approximately 9 tons and was

erected in December 2000.





## **HARUMI PORT PARK**

A port park with beautiful views. Part of the Olympic and Paralympic Village during the Tokyo

2020 Games, the park has fountains, a café, playground, and a seaside terrace that overlooks

the Rainbow Bridge and the central Tokyo/waterfront area. The main entrance also has a memo-

https://www.tptc.co.jp/park/02\_01

rial plague to pass on the Games legacy.

■Location:5 chome Harumi,-Cyuo-ku, Tokyo 104-0053 ■Contact:Harumi Port Park Manage-

ment Office Tel:070-2417-1887

■Filming and photography permits: Office

Tatsumi Seaside Park Management Tel:03-5569-8672 Fax:03-5569-8673

TATSUMI SEASIDE **PARK** 

https://www.tptc.co.jp/park/03\_01

■Location: 2-1-35 Tatsumi Koto-ku. Tokvo 135-0053

■Contact:Tatsumi Seaside Park Management Office Tel: 03-5569-8672 Fax: 03-5569-8673

Tatsumi Seaside Park is adjacent to the Tatsumi Greenway and is surrounded by lush greenery. The park's various facilities for new sports are easy to use for children and adults alike.

Opened June 1, 1993 206,851.25 m Area

Facilities · Barbecue field (Mar. - Nov.only)

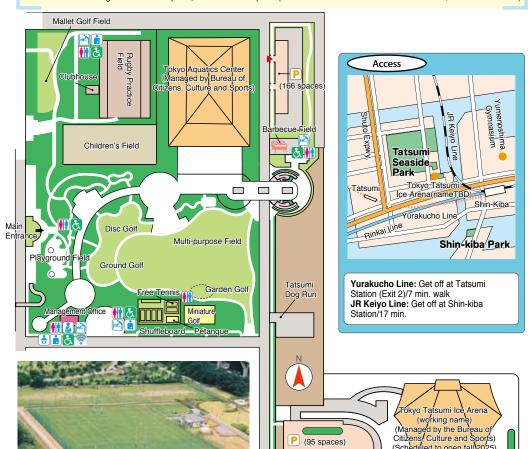
· 1 rugby practice field

· New sports facilities (Closed Dec.29-Jan.3)

· 2 Children's Fields

· Dog run

• Parking: Area no. 1 – 95 spaces, Area no. 2 – 166 spaces (¥ 200 for the first hr. ¥ 200 / hr. thereafter.Max. ¥1,200 for the first 6 hrs.)



Opened December 1,1975

Area 35.501.81 m Facilities ConnecT HARUMI, Observation Space, Grass Garden.

Multipurpose Open Space, Playground, Jogging Path, Five Rings Planting, Seaside Terrace, Flowering Tree Terrace, Parking area (37 spaces): ¥500/hr. (free for the first 30 mins.) ¥1,500 for up to 24 hrs on weekdays

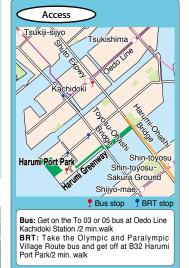
ConnecT HARUMI

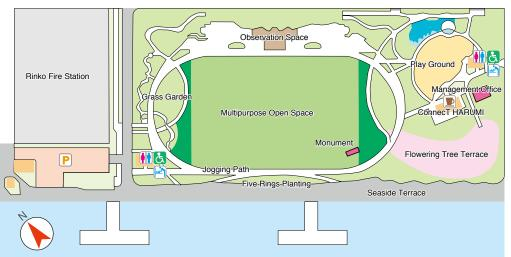
Has a café, garden grill (reservations required), and coworking space.

Name of the café, garden grill, coworking space: O.GARDEN (for more details, visit https://www.o-garden. tokyo/)

















https://kasaikaihinpark.com/en/

Cross the Kasai Nagisa Bridge from Kasai Rinkai Park to reach the expansive West Beach. During shellfish gathering season the beach is bustling with people. The East Beach has been made an environmental conservation zone.

Opened June 1.1989 Area

Hours

4,117,473.01 m<sup>2</sup> (including 4,114,688.68 m<sup>2</sup> of water) 9:00 a.m. to 5:00 p.m. (Extended seasonal park hours.)

1/1 6:00 a.m. to 5:00 p.m.

4/15 - 7/19 (Saturdays/Sundays/Holidays) Park closes at 6:00pm

7/20 - 8/15 Park closes at 7:00pm 8/16 - 8/31 Park closes at 6:00pm

#### Sea Breeze Plaza

An area for enjoying sports and recreation making use of the wind such as sport kites.







JR Keiyo Line: Get off at Kasairinkaikoen Station/11 min. walk Bus: Get on the Rinkai 28-1 bus at Kasai Station on the Keiyo Line or the Nishikatsu 20 Otsu at Nishi-Kasai Station and get off at Kasairinkaikoen Station/11 min. walk

■Location: Near Rinkai-cho

6chome, Edogawa-ku,

■Contact:Kasai Marine Park

Management Office

Tel: 03-5696-4741

Fax: 03-5696-3999

Tokvo 134-0086

· For those coming by car, there is parking in Kasai Rinkai Park

Note the following are prohibited:

· Swimming without a permit · Fishing on the beaches or Kasai Nagisa Bridge

## Kasai Marine Park and the Ramsar Convention

In October 2018, Kasai Marine park was recognized as a wetland of international importance and became Tokyo's first Ramsar Site.

This park is a valuable example of the conservation of a vast natural wetland in a megacity, with human activities and rich nature coexisting in harmony.









■Location: 3-1-2 Wakasu, Koto-ku, Tokyo 136-0083

■Contact:Wakasu Seaside Park

Tel: 03-3522-3225 0570-072-562(Golf Links) Fax:03-3522-3224

Access

https://www.tptc.co.jp/park/03\_07

A park surrounded on three sides by ocean. The park includes a golf course reminiscent of rolling green hills. Visitors can also enjoy fishing on an ocean dock or from an artificial shore.

Opened December 1, 1990

830,177.65 m<sup>2</sup> (including 53,951.00 m<sup>2</sup> of water) Note: Golf links and ocean fishing dock, etc. 782,942.39 m

(including 37,450.54 m of water)

Yacht Training School (area managed by Bureau of

Citizens, Culture and Sports)

47.235.26 m<sup>2</sup> (including 16.500.46 m<sup>2</sup> of water)

Facilities Golf course (54 ha, 18 holes, 6,906 yards, par 72)

· Golf practice facilities

· Parking area (322 spaces)

¥ 400 for the first 1 hr., ¥ 100/hr. thereafter

¥ 1,000 for up to 24 hrs.

· Ocean fishing dock

Cycling road (connects to Koto Ward Wakasu Public Park)

[Ocean fishing dock · Artificial shore]

Hours · Ocean fishing dock : 6:00 a.m.-9:00 p.m.

· Artificial shore : Open all day

\*During inclement weather, the use of facilities may be restricted.

Please be careful of wind and waves, and mind your footing. [Golf Links]

https://wakasu.golftk.com/

Closed • 1st,2nd,4th,and 5th Tue.

(If Tue.is a holiday, the following day.)

Dec.31 – Jan.1

Shuttle · A shuttle runs between Shin-Kiba Station and Wakasu Golf Links. Please contact the park for details. (20570-072-562)

[Golf practice range] Size: 200 yards, 20 stalls Hours: 6:30 a.m. - 10:00 p.m.

Customers not using the golf course can begin to use facilities at 10:30 a.m.

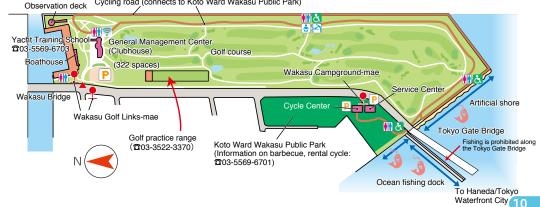
Cycling road (connects to Koto Ward Wakasu Public Park)



Camparound at Shin-Kiba Station on the JR Keiyo, Yurakucho, and Rinkai lines and get off at Wakasu Golf Links if headed to Wakasu Golf Links or the Yacht Training School, or get off at Wakasu Campjo if headed to the ocean fishing dock.

Car: Take the Shuto Expressway Bayshore Route, exit the Shin-Kiba Ramp, and head toward Tokyo Heliport, Approx. 5 min.: Golf course, Yacht Training School Approx. 8 min.: Ocean fishing dock











-ku, Tokyo 143-0001 ■Contact:Tokvo Port Wild Bird Park Management

Location: 3-1 Tokai. Ota

Office

Tel: 03-3799-5031 Fax: 03-3799-5032

https://www.tptc.co.jp/park/03\_08

Tokyo Port Wild Bird Park serves as a place for birds to build nests and raise chicks in early summer, a stopover point along their long migration route in the spring and fall, and a place to hunker down in the winter. The park also conducts various events where visitors can become more familiar with and learn about nature.

\*Collection of wild animals is prohibited.

Opened April 1, 1978

Area

Hours

363,108.79 m<sup>2</sup> (including 121,444.55 m<sup>2</sup> of water)

Nature Observation Center Facilities

1F: Exhibition space, library space, observation space

2F: Park Ranger space, observation space, audiovisual room

3F: Observation space B1F: Mudflat Boardwalk Nature Study Center

Wood bungalow used for educational events and crafts

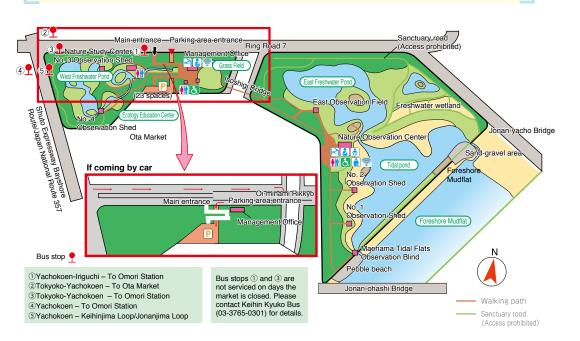
Parking area (23 spaces)/free

Note: Please contact the park in advance if coming via a large bus. Feb. - Oct.: 9:00 a.m. - 5:00 p.m. Nov. - Jan.: 9:00 a.m. - 4:30 p.m.

Last admission: 30 minutes prior to closing time.

The same follows for the Nature Observation Center.

Mon. (If Mon. is a public holiday, the park is closed the following Tue.) New Year's holiday (Dec. 29 – Jan. 3) Closed





Individual

300 ven

150 yen

Free

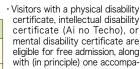
Admission

Adults High school students and

Seniors age 65 and up /

unior high school students





Junior high school students residing or studying in Tokyo must present appropriate documentation to receive free admission.

43.45.47 or bus at the East Exit of JR Omori Station or Keikvu Heiwaiima Station and get off at Tokyo Port Wild Bird Park or Wild Bird Park.

min. walk

Access

Tokyo Port Wild Bird Park

Monorail: Get off at Rvutsu Center/15

Keikyu Bus: Get on the Mori 24, 32, 36,



Binocular rental for bird watching is available free of charge. Please do not hesitate to request a pair.

Group Annual Passport

1.200 ven

600 yen

#### Learn and have fun at the same time -Nature observation and educational activity support

240 ven

120 yen

Free

Park rangers are happy to offer explanations and answer questions on the lifestyles of birds in the park and the surrounding natural environment. Tokyo Port Wild Bird Park also offers observation programs with content tailored to specific requests for school field trips nature events conducted by local clubs(book in advance).

#### A place for volunteering

Tokyo Port Wild Bird Park is also a place where volunteers engage in such activities as environmental management. providing nature education to visitors, and managing events. The park is always accepting new volunteers.

Example of events include tours of the tidal pool and exploration tours of the park. Please contact the park for more information on event schedules and other information.

## **East Asian-Australasian** Flyway Partnership

The East Asian-Australasian Flyway Partnership is an international project in which countries and NGOs from regions where the waterfowl of Japan and other nations migrate such as the U.S., Russia, China, South Korea, Southeast Asia, and Australia work together to promote the preservation of waterfowl and the wetlands which are their habitat. Tokyo Port Wild Bird Park, together with other areas such as Yatsu-higata, Osaka Nankou Bird Sanctuary, and the mouth of the Kuma River in Kumamoto Prefecture, participates in this partnership as an important habitat for sandpipers and plovers.









■Location: 4-1-19 Yashio. Shinagawa-ku, Tokyo 140-0003

■Contact:Oi Sports Center Tel: 03-3790-2378 Fax: 03-3790-2993

https://seaside-park.jp/park\_ooisports-en/

A park equipped with a wide variety of sports facilities. On certain days the class 3 certified track and field facilities are available for use by the general public.





0

Opened April 1, 1978

454,271.75 m²(4 Yashio, Shinagawa Ward 1 Tokai, Ota Ward) Area

(Total area for Sports Forest and Nagisa Forest, including 50,273.75 m of water)

Facilities Track and field facilities. The class 3 certified track and field facilities with an 8 lane, 400 m track is suitable for holding all types of track events. Other facilities include changing rooms and photo finish equipment.

Baseball fields: 6 diamonds (4 equipped with lighting for night

Tennis courts: 12 hard courts (6 equipped with lighting for night

Oi Sports Center: Conference rooms, changing rooms, shower rooms, and other facilities

Seseragi Forest

Field: Enjoy picnics and sunbathing

Parking: Area no. 1 - 190 spaces, Area no. 2 - 100 spaces (300 yen for the first hour, 100 yen/30 min thereafter)

Shiosai Dog Run

\*For details on facility hours, please see the park's website or inquire by phone.

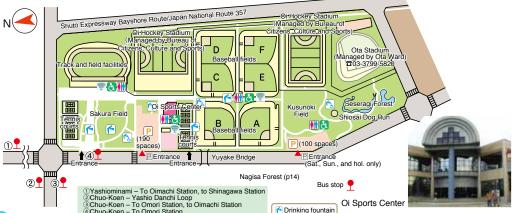
Park closed: Dec 31 and Jan 1



Monorail: Get off at Oi Keibaio-mae Station/7

Bus: Get on the Shina 91 bus at the East Exit of JR Shinagawa Station or the I 92 bus at the East Exit of JR Oimachi Station and get off at Yashiominami/5 min. walk

Keikvu Bus: Get on the Mori 22 bus at the East Exit of JR Omori Station or Keikyu Omori-Kaigan Station and get off at Central







https://seaside-park.jp/park nagisa-en/

■Location: 4-2-1 Yashio, Shinagawa-ku, Tokyo 140-0003

■Contact:Oi Sports Center Tel: 03-3790-2378 Fax: 03-3790-2993

0

Oi Central Seaside Park Nagisa Forest is a place where visitors can get closer to nature. including rich greenery and the waterfront. Visitors can enjoy a refreshing stroll in the forest, bird watching, and fishing on the shore.





Can you find this spot? [Portrait of Three People, Three Ways]

## Nagisa Forest Ooini Volunteer Group

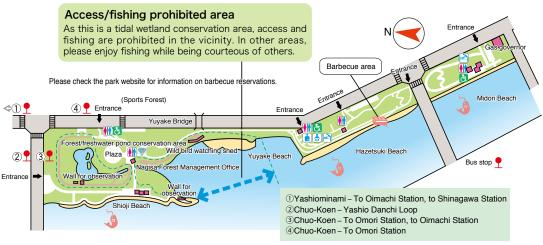
The group commenced activities in September 2002 in order to raise a forest to be loved by all in the Nagisa Forest area. The group devotes its efforts to restoring the natural environment of the forest and tidal flats, cleaning the park, and making compost.

In the spring and summer, the group holds nature observation events and carries out activities aimed at educating Tokyo residents about the natural environment of Nagisa Forest.





#### Nagisa Forest Management Office is closed Dec.29-Jan.3





https://seaside-park.jp/park\_jonan-en/





JONANJIMA SEASIDE PARK

Keikyu bus:Get on the Mori 32 bus

(Jonanjima Loop) at the east entrance to JR

Omori Station, in front of Heiwajima Station,

or in front of Tokyo Monorail Ryutsu Center Station and get off at Jonaniima 4-chome/3

P Bus stop

Access

■Location: 4-2-2 Jonanjima, Ota-ku. Tokvo 143-0002 ■ Contact:Jonanjima Seaside Park Management Office Tel: 03-3799-6402 Fax: 03-3799-6403

Wave Field

Tidal pond

subasa Dog Ru

sphalt Field

Pergola

Grass Field

Gazebo

Playground

With camping grounds, a dog run, and a beach boardwalk, you'll feel like you're at a resort while still in Tokyo. Visitors to the park can also get an up close view of ships entering and leaving the Port of Tokyo as well as planes taking off and landing at Haneda Airport.

Opened July 6, 1991 Area 199,532.56 m (including 75,610.00 m of water) Facilities Campground no. 1: 20 sites Campground no. 2: 18 sites / Auto camping site: 22 sites / Fire circle kitchens: 5 / Outdoor hearths: 42 Skateboard / Dog run Parking: Area no. 1 - 85 spaces Area no. 2 - 190 spaces (300 yen for the first hour, 100 yen/30 min thereafter, 500 yen(one-time fee) for campground users) Campground Closed / Every Wednesday

min. walk · If Wed. is a hol., the campground is closed the following Thu. However, the campground does not close between 3/26 - 4/5 and 7/21 - 8/31.

· For urgent matters on Wed., please contact Oi Sports Center. (Tel:03-3790-2378)



## **Aomi Kita Port Park**



■Features: Connects Aomi Minami Port Park and Higashi Yashio Greenway. The first Antarctic observation ship "Sova" is moored and exhibited for preservation.

■Location: 2 chome Aomi, Koto-ku

■Contact: Park Center Tel: 03-5531-0852

Access

#### Yurikamome:

Get off at Tokyo International Cruise Terminal Station/3 min. walk

#### **Aomi Minami Port Park**



Features: The land side and the sea side of this park have different features. This land side is modeled after a traditional Japanese garden. The sea side that runs along the channel is located right next to the

container berths. ■Location: 2 chome Aomi, Koto-ku

■Contact: Park Center Tel: 03-5531-0852



#### Access

#### Yurikamome:

Get off at Telecom Center Station

#### Mizu-no-hiroba **Park**



■Features: The park is divided into three

■Location: 1 and 2 chome Aomi, Koto-ku

3 chome Ariake, Koto-ku

■Contact: Park Center



sections. Feel the sea breeze while looking out at the water buses.

Tel: 03-5531-0852



#### Access

Get off at Aomi Station or Tokyo Big Sight Station/1 min. walk

## **Tatsumi Greenway**





■Features: Grassy field and a green tree-lined path. A famous spot to view the cherry blossoms, which is also used as a filming spot for TV dramas.

■Location: 1 and 2 chome Tatsumi, Koto-ku ■Contact: Tatsumi Seaside Park Administration Office

Tel: 03-5569-8672



#### Access

#### Yurakucho Line:

Get off at Tatsumi Station

## Keihinjima Tsubasa Park 🚻 🖸 🏟 🐃 ■Features: Park has approx. 1km of shoreline facing Haneda Airport. View planes

as they take off and land and imagine your own vacation.

■Location: 2 chome Keihinjima, Ota-ku

■Parking: 13 spots



Keikyu Bus: From the East Exit of JR Omori tation, Keikyu Omori Kaigan or Heiwajima ous and get off at Keihinjima Kaijo Park

16

# Forest Creation Area is currently under construction and is closed to visitors, including for photography/filming. Please visit during special openings or when events are held.

# Tree planting Planting base construction

Current state of the forest



Rendering of completed park

Umi-no-Mori is a project that will transform a portion of the Inner Central Breakwater Reclamation Area. located at the entrance to the Port of Tokyo, into a forest with a planned area of approximately 149 hectares

Recycling resources: Tokyo have been working to create a forest that places importance on recycling resources, including making compost from leaves and branches pruned at Tokyo parks or from roadside trees, and then mixing

Collaboration with citizens: A community project in collaboration with private enterprises was completed in fall 2015. Currently, development of the forest is continuing with cultivation efforts such as weeding and thinning.



Composting



Pruned leaves and branches from landscaping work performed in the parks and for roadside trees in Tokyo's 23 wards were turned into the compost needed as the foundation to plant Umi-no-Mori. This made effective use of resources and cuts costs.



Growing saplings from acorns



Fundraising and public appeals to support raising saplings and tree planting have been concluded. Thank you for your support!



About Umi-no-Mori Project

that with soil generated by construction projects to create soil.

(including 54 hectares of water).

2 Features

(Scheduled to open in spring 2025)



Rendering of Visitor Center \*Facility will be temporary at time of park opening. The permanent facility is scheduled to open at the end of FY 2026.

■ Umi-no-Mori Inquiries

☎ 03-5320-5578 https://www.kouwan.metro.tokyo.lg.jp/kanko/uminomori/

Please visit the websites below to learn more about Sea Forest Waterway.

· Sea Forest Waterway Management Consortium (designated management):

**3** 03-3599-5420 https://www.uminomori.tokvo/

## **Umi-no-Mori Club**

Umi-no-Mori Club is made up of members. including companies, that support the Umi-no-Mori project.

Through a diverse array of exciting events held by members, Umi-no-Mori is introduced to the many who attend.



Park manager (designated manager)	Parks under management	Telephone (management office)
Tokyo Rinkaifukutoshin Group	Odaiba Marine Park and 11 other parks(P.3, 4, 5, 6, 16)	雷 03-5531-0852 雷 03-5500-2455 (Filming and photography)
East Area Parks Group	- Harumi Port Park (P.7)	☎ 070-2417-1887
<u>                                     </u>	_ Tatsumi Seaside Park and 6 other parks(P.8, 16)	<b>13</b> 03-5569-8672
Kasai Marine Park Partners	Kasai Marine Park (P.9)	<b>7</b> 03-5696-4741
Wakasu Seaside Park Group	- Wakasu Seaside Park (P.10)	☎ 03-3522-3225 ☎ 0570-072-562(Golf Links)
Tokyo Port Wild Bird Park Group	Tokyo Port Wild Bird Park (P.11, 12)	<b>1</b> 03-3799-5031
"Amenis Group" for Marine Parks Management team	- Oi Central Seaside Park (P.13, 14)	<b>13</b> 03-3790-2378
	- Jonanjima Seaside Park (P.15)	☎ 03-3799-6402
<u>l</u>	- Shinagawa Kita Port Park and 12 other parks (P.16)	<b>☎</b> 03-3790-2378
Ariake Tennis Management Team	- Ariake Tennis Park	☎ 03-3529-3301

1	
2	3
4	
5	6
7	

Front cover 1.Kasai Marine Park 2.Oi Central Seaside Park 3.Tokyo Port Wild Bird Park (Little tem) 4.Odaiba Marine Park 5.Symbol Promenade Park

6.Tatsumi Greenway 7.Wakasu Seaside Park

Bureau of Port and Harbor official SNS accounts - Providing information on Port of Tokyo and Tokyo Waterfront City.

X (Twitter) https://twitter.com/tocho kouwan Facebook https://www.facebook.com/Port.of.Tokyo.Japan



#### Marine Parks Section. Waterfront Development Division. **Bureau of Port and Harbor**

2-8-1 Nishi-Shiniuku, Shiniuku Ward, Tokyo 163-8001 **☎**03-5320-5576 (direct) https://www.kouwan.metro.tokyo.lg.jp/kanko/park/



#### Marine Parks Guide

Issued April 2024

Issue: Marine Parks Section, Waterfront Development Division, Bureau of Port and Harbor, Tokyo Metropolitan Government Production and printing: Shinso Create Registration no.: (5) 19



